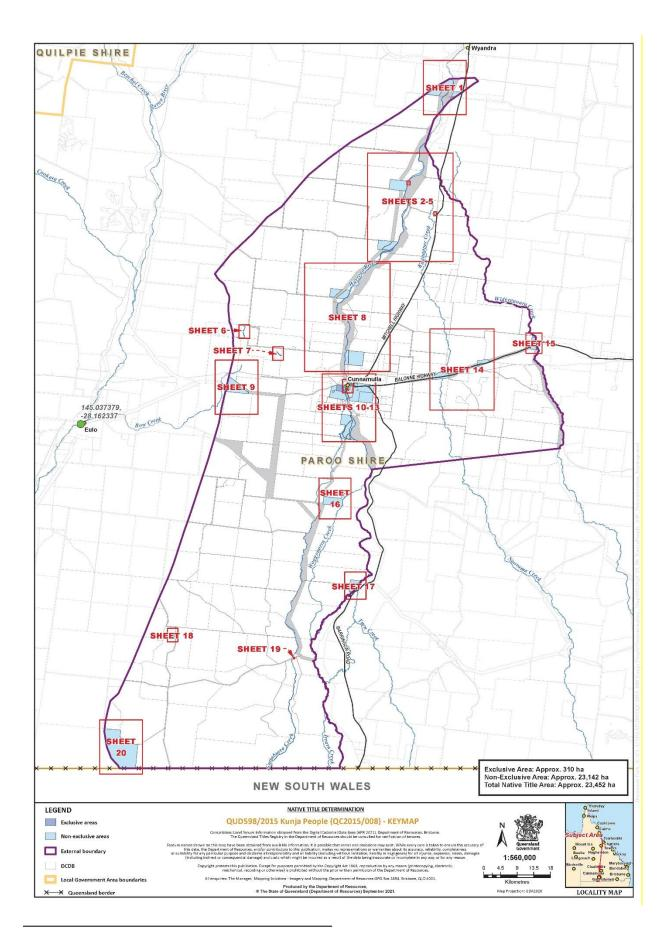
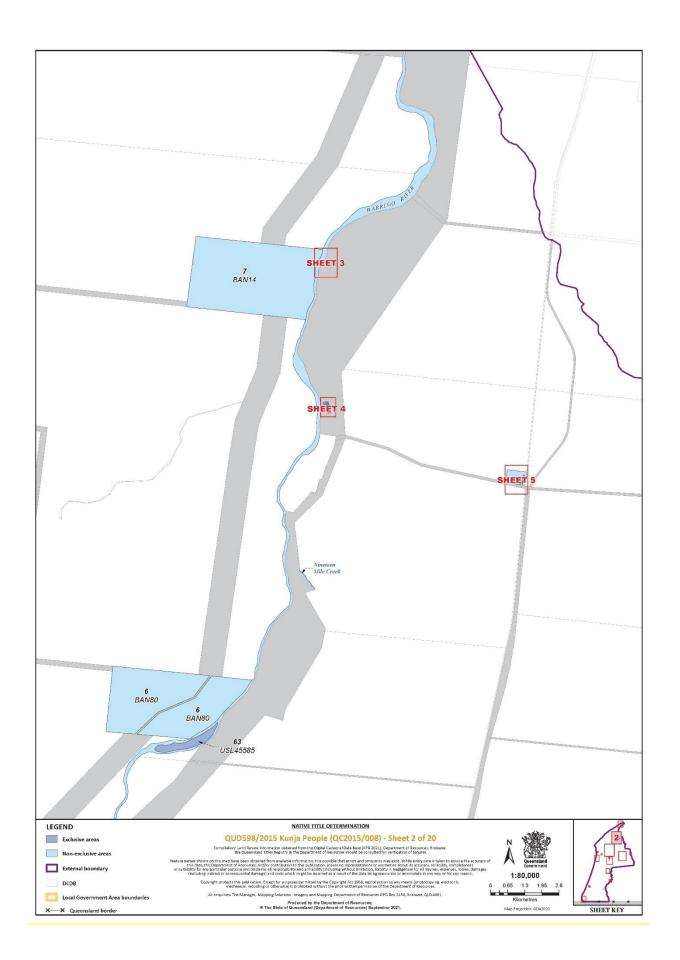
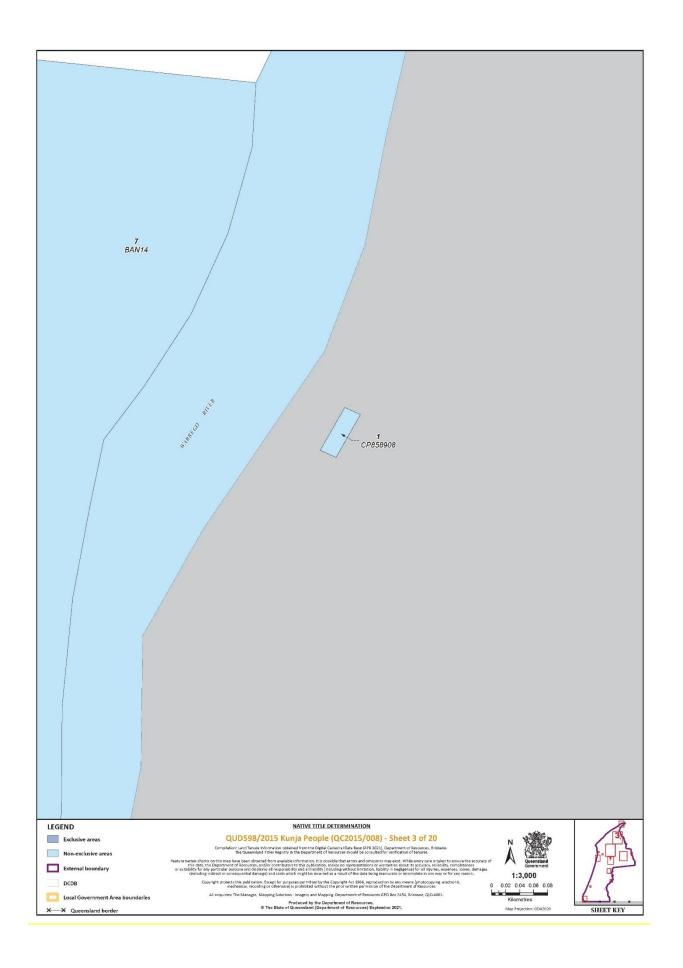
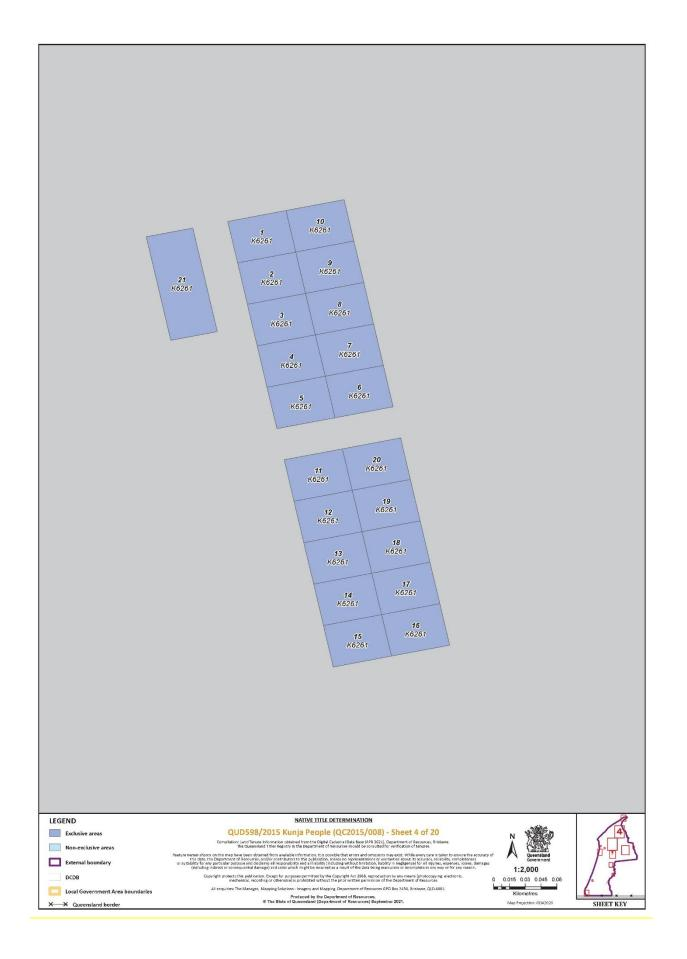
SCHEDULE 6 – MAP OF DETERMINATION AREA

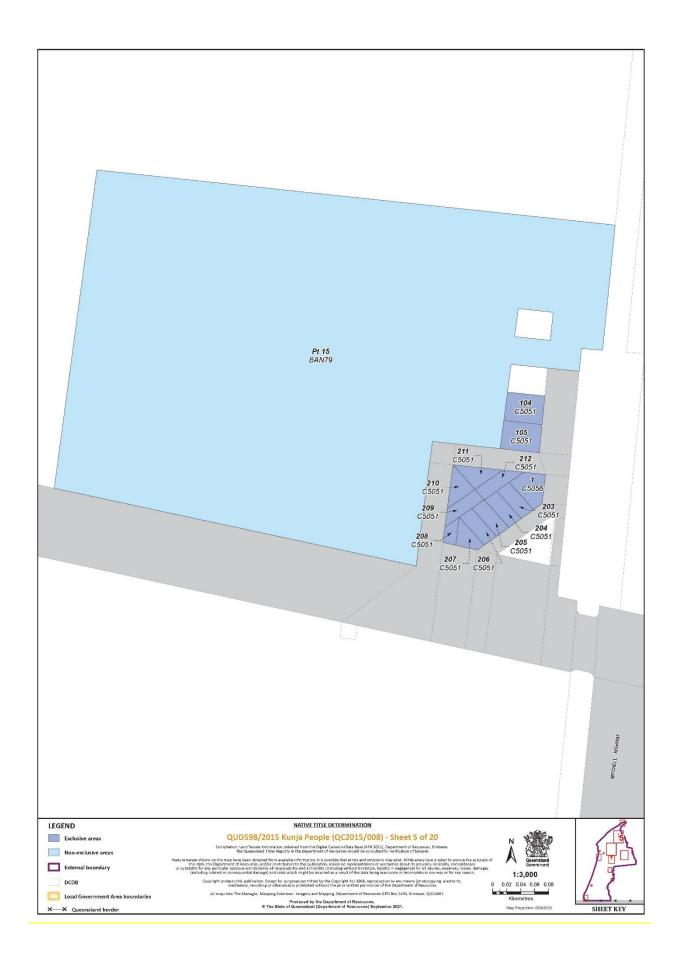







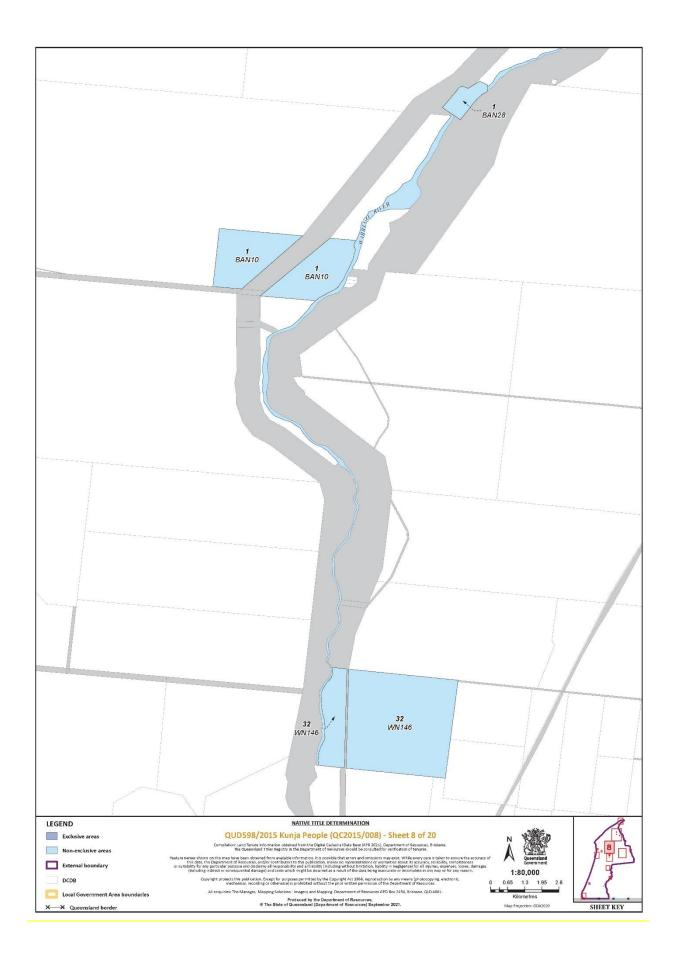




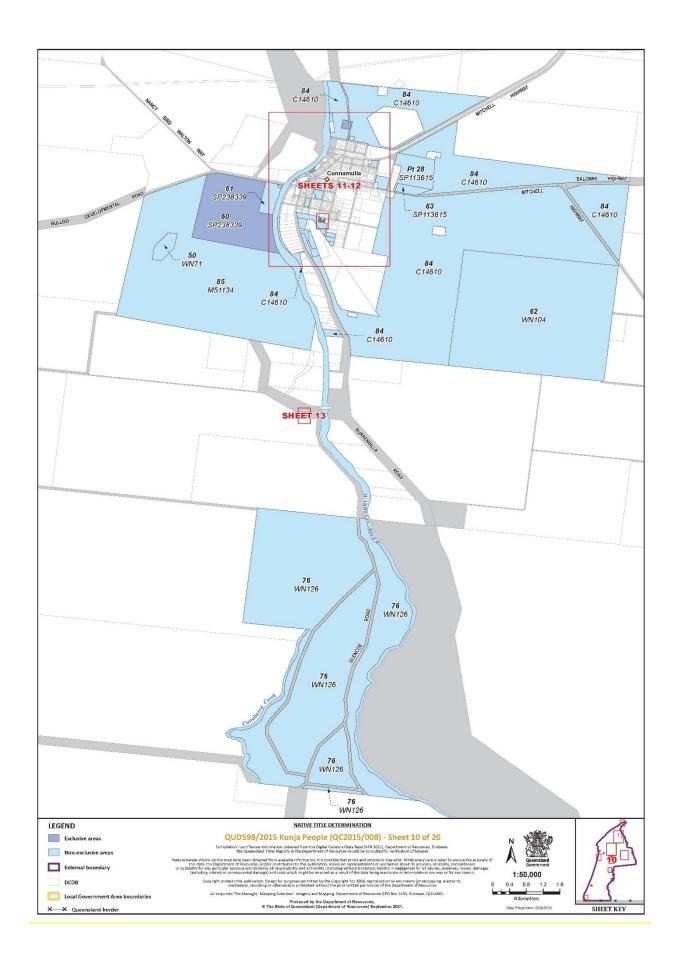


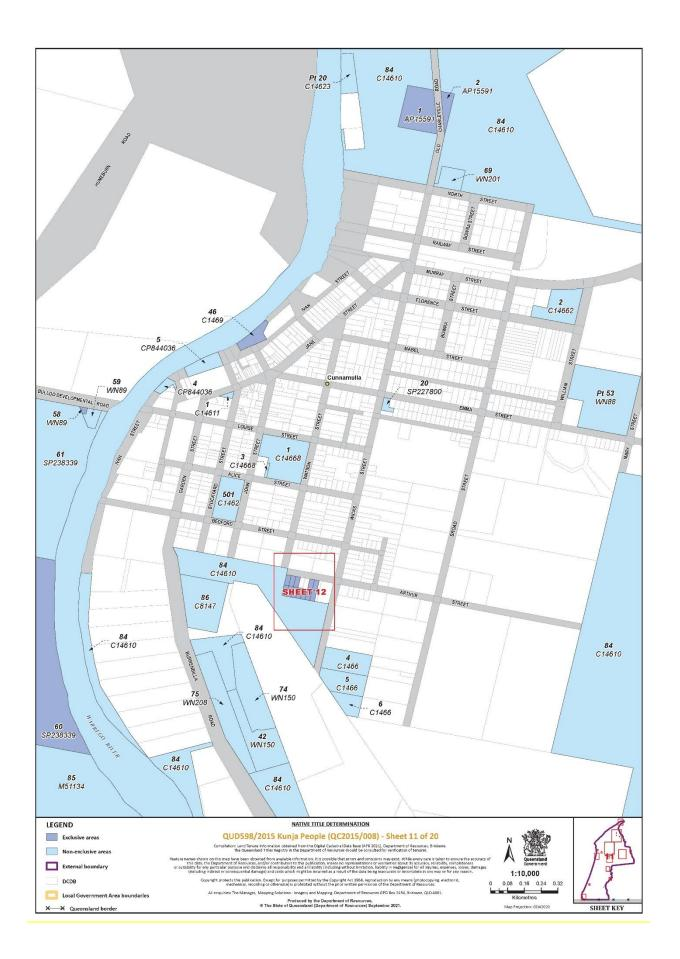
	July Contract of C	
LEGEND Exclusive areas Non-exclusive areas External boundary	INTERPRETENT OF THE ADDRESS OF THE A	N Werenard
External oculturary DCDB Local Government Area boundaries X—X Queensland border	Copyright protects this publication. Except for purposes permitted by the Copyright Act 1968, reproduction by any means (photocopying, electronic, methanical, recording or otherwise) is prohibited without the prior written permission of the Department of Resources.	1:10,000 0 0.08 0.16 0.24 0.32 Kionettes Mac Prejeties: GDA2023 SHEET KEY

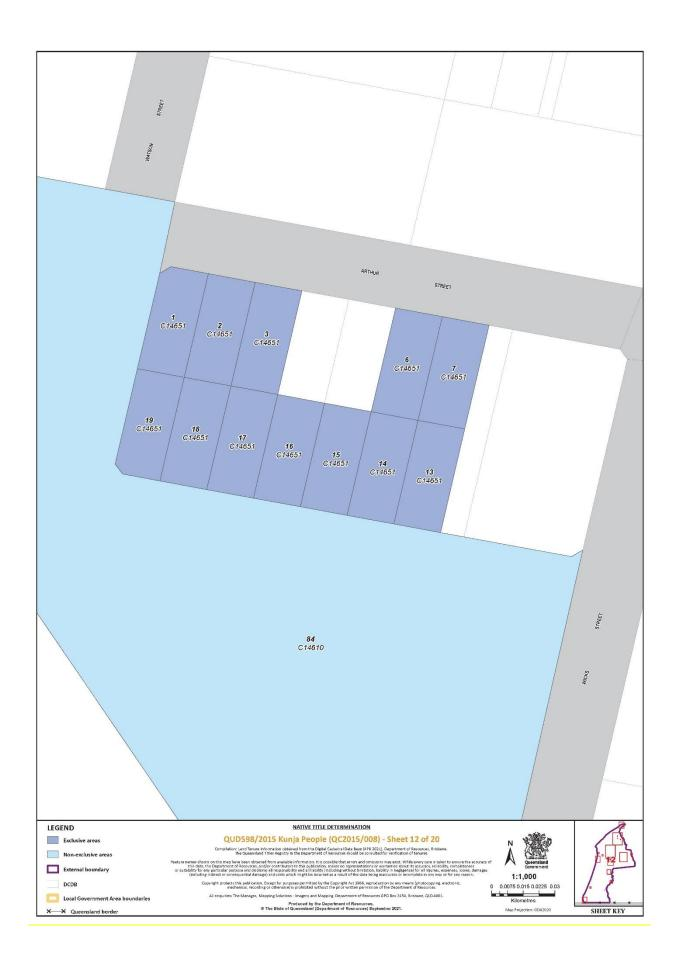


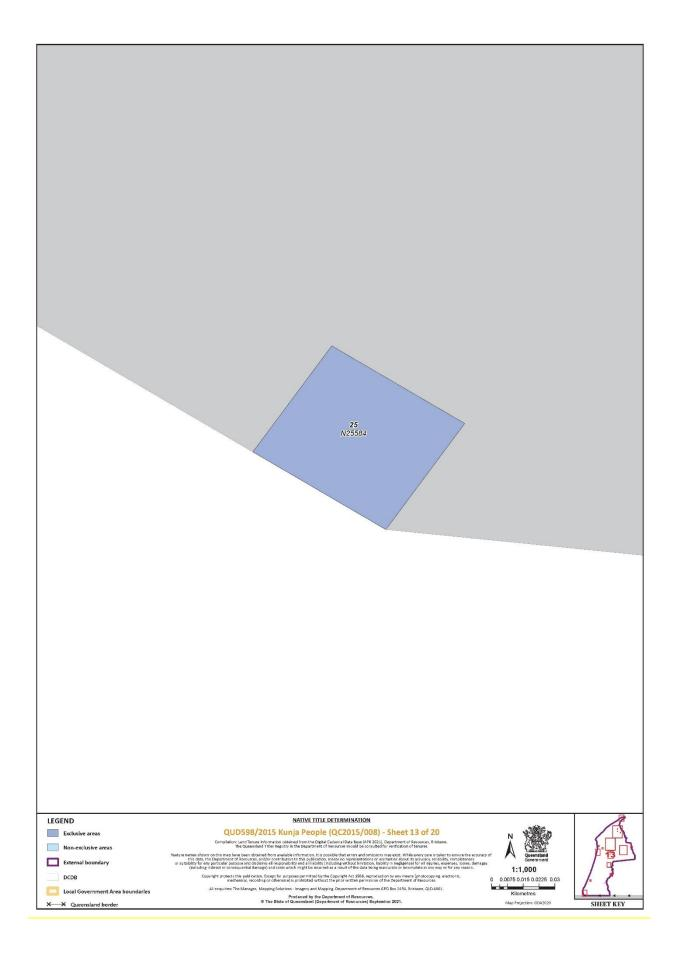




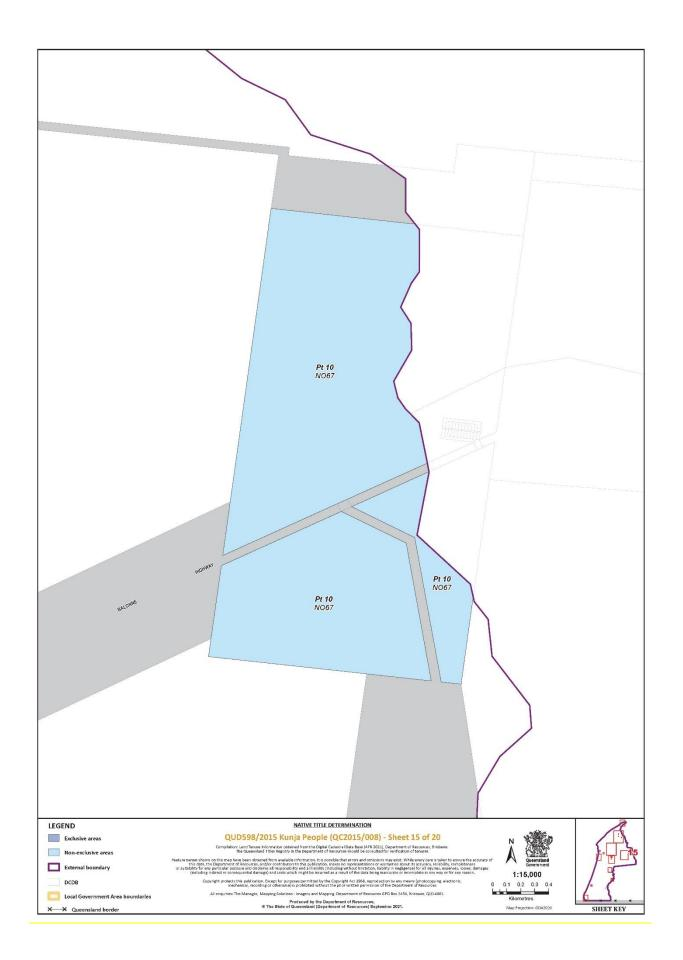












	reck
	Reality CL
	(king
	4 W5344
	W5344
L	
Cuttaburra	
Creek	
LEGEND	NATIVE TITLE DETERMINATION
Exclusive areas	QUD598/2015 Kunja People (QC2015/008) - Sheet 16 of 20
Non-exclusive areas	Completion: Lev Tenner to formation obtained from the Digital Calcular Data Base (PR 2021). Department of Separation Ba
External boundary	relation and mere shown on this may have been advanced from variable information. It is coulds in the stream and monitories may west. While avery ceres to the score and t
DCDB	tincicular indirect or consequential damage and address which might be neuroid as a result of the data being inscrutere or incomplete an any way of or any reason. Copyright potents this publication. Except for purposes permits by by the Copyright potential (1468, repoclated on by any meets liphtacopyright exception). Resolution: resolution: recording or defension is publicated without the prior matters permits on the Department of Resources. 0 0.25 0.5 0.75 1
Local Government Area boundaries	All enquiries: The Manages, Mapping Solutions - Imagery and Mapping. Department of Resources GPD Box 2454, Brisbane, QLD 4001.
X X Queensland border	Produced by the Department of Resources, Kalometres New Set e The State of Queensland (Department of Resources) September 2021. Nace Projection: 604.2/22) SHEET KEY

